






_ _ _ _ _

SUBSTATION

COUNTY BOUNDARY



 $\bigcirc \qquad \mathsf{PHOTO} \ \mathsf{LOCATION}$







SIMULATION 1

Looking North from the corner of Crested Eagle Ln. and Midview Rd. 7/15/21 • 2:31 pm








SIMULATION 2

Looking North from Messer Rd. near John Rolfe Middle School 7/15/21 • 2:11 pm












SIMULATION 3

Reconductor only of wires on lattice towers. Looking , Northwest from Willson Rd. toward Pocahontas Pkwy. 7/15/21 • 1:08 pm









SIMULATION 4

Looking North from Ruddy Duck Rd. at the entrance to Four Mile Run Swimming Pool 7/15/21 • 11:47 am









SIMULATION 5

Looking North from Strath Rd.

7/15/21 • 10:10 am

